#### **Review Article**

# Study of the influence of relay elements on the erosion process on the basis of GIS technology

# ZH Aliyev<sup>1\*</sup> and TA Hajiyev<sup>2</sup>

<sup>1</sup>Institute of Soil Science and Agrochemistry of the National Academy of Sciences of Azerbaijan, Azerbaijan

<sup>2</sup>West Caspian University, Baku, Azerbaijan

#### Annotation

Erosion has become widespread in the local climatic conditions of Azerbaijan. From this point of view, different types of erosion (washing, erosion, deflation, etc.) can often be found in many soil types formed in the territory of the republic. It should be taken into account that as a result of erosion, the top fertile layer of the soil is washed away and as a result, the soil is deprived of the humus layer. In the presented article, the effect of relief elements on the erosion processes occurring in the lands of Gadabay region was studied on the basis of GIS technologies.

# Introduction

The more eroded the soil, the more its non-eroded type, its granulometric, physical and chemical composition, water, air, thermal regime, bioecological properties, etc. will differ sharply in terms of indicators. To place the obtained information on electronic maps, it is enough to refer to the software "GIS", which is the most modern and convenient tool, which will help us to process dynamic information of any shape and size [1-3]. Through this program, we have the opportunity to both analyze and visualize the mechanisms of interaction of complex complexes that are closely interrelated in nature. At the same time, the system itself allows us to make a comprehensive analysis of natural and anthropogenic processes occurring in nature and in various sectors of the economy, as well as to identify global factors that contribute to these processes. One of the basic functions of the Geographic Information System is the design and construction of the database. The first step in designing a database is to identify and refine the information we need. At this stage, the information is sorted so that it can be easily identified and entered into the database in the form of raster or vector layers. The quality of the analysis results depends on the quality of the data entered directly into the database. The main role here is played by the appropriate selection of the final information raw material. Information-bearing media that can be the final raw material are mainly field measurements, GPS coordinate data of field support points, satellite images of the area (Landsat 2, 8)

#### More Information

\*Address for Correspondence: ZH Aliyev, Professor, Institute of Soil Science and Agrochemistry of the National Academy of Sciences of Azerbaijan, Azerbaijan, Tel: +994504242130; Email: zakirakademik@mail.ru

Submitted: 13 May 2020 Approved: 28 May 2020 Published: 29 May 2020

How to cite this article: Aliyev ZH, Hajiyev TA. Study of the influence of relay elements on the erosion process on the basis of GIS technology. Ann Civil Environ Eng. 2020; 4: 030-033.

DOI: 10.29328/journal.acee.1001023

**Copyright:** © 2020 Aliyev ZH, et al. This is an open access article distributed under the Creative Commons Attribution License, which permits unrestricted use, distribution, and reproduction in any medium, provided the original work is properly cited.

**Keywords:** Exposition; Slope; Electronic map; Landscape; Relief; Raster palette

Check for updates

#### OPEN ACCESS

and cartographic data (land maps, topographic, geological, etc.). The final data can be of different projections and sizes. The low accuracy of the final data results in less information being obtained and a higher accuracy layer not being created. In order to avoid such a situation, it is necessary to have information about the accuracy of the base data, especially their dimensions. The next step is to enter the final data into the database and create layers on the data. The method of data entry into the system depends on the type of final data. Then comes the next step, which is the process of processing data in the database. During this process, the final data is gathered together into a single projection. In any case, it is possible to change one projection to another, as well as transform data from raster format to vector or vice versa [4].

# Research object and methodology

The object of research was mountain-brown and mountainblack soils formed in different views of the northern slope of the northern part of the Lesser Caucasus. The degree of soil erosion at the object of study was determined on the basis of the comparative geographical methodology proposed by KA Alakbarov, and the determination of morphogenetic features by SHG Hasanov.

# Analysis of results.

The high altitude and slope of the slopes create favorable



conditions for erosion processes. The creation of a DEM (Digital Elevation Model) model of the area with the help of GIS technologies combines the following procedures [5] (Figure 1).

The first stage includes scanning of topographic maps and geographical closure in the coordinate system, digitization of the map, creation of altitude and isolation vector layers, electronic design of topographic maps at a scale of 1: 100,000. With the help of the DEM model, it is very quick and easy to create a map of exposure and slope rates based on GIS technologies (Figure 2). Different characteristics of the slope of the relief of the area where the soil layer is formed are widely used in geographical research. One of the main morphometric indicators of Gadabay region is shown on the map of inclination rates. As shown in the figure, the red parts indicate steeper slopes, slopes with a slope of more than 27-34 ° belong to the category of very steep slopes. The green parts indicate relatively flat areas. As the slope of the area decreases, the relief becomes flat, and as the slope increases, the slope stiffness increases. In mountainous areas, the slope of the slopes is 27 ° and more, which causes landslides. The slope of the slopes and the direction of elongation affect the direction of runoff, the density of

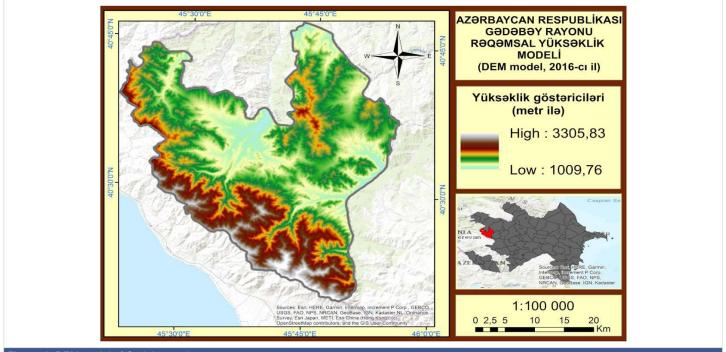


Figure 1: DEM model of Gadabay region.

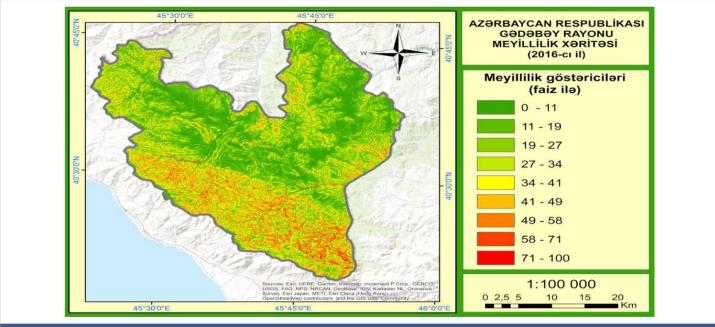


Figure 2: Inclination map of Gadabay region.



vegetation, soil moisture and temperature. Therefore, these factors are one of the main causes of landslides. Slope stiffness analysis using ArcCIS version 10.3 showed that the average slope stiffness in the mountainous areas of the study area is 27-34 degrees. The main component of landscape formation is the slope of the topographic layer. Many areas of the region are formed between 1000-2000 m altitudes (Figure 3)

Clearly, this factor creates sufficient fertile conditions for the formation of moisture, as well as soil and vegetation.

Spatial analysis of the slope slope directly confirms their connection with the geo-lithological and morphostructural

structure of the area. Active landslides are more pronounced on slopes at altitudes of 1000-2000 m. This is due to the lithological composition of the rocks that make up these slopes and the high amount of atmospheric sediment [6,7].

One of the main morphometric indicators of slopes is the exposure. It characterizes the degree of solar energy supply of the slopes. Exposure is measured clockwise, passing a full circle from 0 degrees to 360 degrees. Each color indicates the degree of illumination of the area on the map (Figure 4).

The southern slopes are represented by shades of green and blue, the northern slopes by red and pink, the western

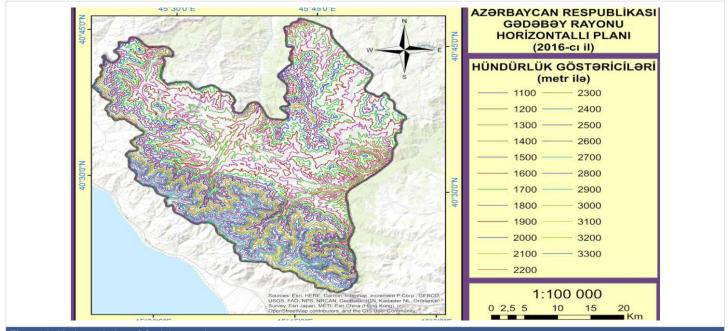


Figure 3: Horizontal plan of Gadabay region

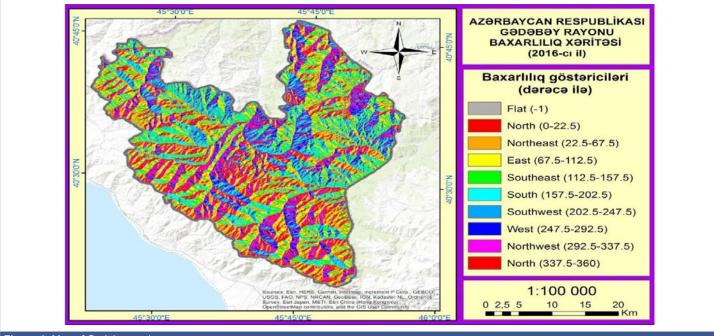


Figure 4: Map of Gadabay region.



slopes by blue, and the eastern slopes by yellow. Gray color indicates a relatively smooth surface. Depending on the total duration of the sun's rays, the exposure of the slopes is divided into the following types:

1. Cold in the range of 0  $^\circ$  -22.5  $^\circ$  to 337.5  $^\circ$  -360  $^\circ;$ 

2. Moderate cold in the range of 22.5  $^\circ$  -67.5  $^\circ$  to 292.5  $^\circ$  -337.5  $^\circ;$ 

3. Warm in the range of 67.5 ° -112.5 ° to 157.5 ° -202.5 °;

4. Medium heat in the range of 112.5  $^\circ$  -157.5  $^\circ$  to 202.5  $^\circ$  -247.5  $^\circ.$ 

From the digital version of the solar exposure of the slopes, a quantitative assessment of the different lighting of the slopes is given. The value of each cell in the exposition network indicates the direction of inclination. Since there is no direction of smooth descents, it takes the value -1. The exposition map of the slopes compiled in electronic format allows to analyze the spatial regularity of the lighting of the region.

This makes it easier for us to assess the conditions under which the landscape is formed in terms of heat supply. The first approach reflected the proportional duration of direct exposure to the sun's rays. The processing of the obtained data allows to compare the fields, to find the regularity of spatial expansion on them. Each field selected on the digital map is numbered sequentially. The parts are then grouped according to the main types.

According to the exposition, the slope is divided into two types - cold and hot. The transitions are treated as moderately cold and moderately warm.

Cold and moderately cold slopes predominate. While landslides and denudation processes predominate on the northern slopes, the southern slopes are dominated by surface and linear erosion processes. Due to the sparse vegetation of the southern slopes, which are well warmed by the sun's rays, the soil layer can partially preserve its structural composition without being completely washed away by atmospheric sediments.

#### The result

As a result of field and chamber surveys conducted in 2014-2016, it was determined that brown mountain-forest soils are formed on slopes with an inclination of 11%, and other soils with an inclination of 11% (on a relatively smooth part of the relief). A small part of the study area is soil resistant to leaching (hazard grade I - 6.5% of the total area). Medium-grade II hazardous soils make up 11.6% of the total area, and low-grade III hazardous soils make up 9.0% of the total area.

#### References

- Aliyev AH, Mikayilova HH. Natural conditions of Azerbaijan and the development of the erosion process, measures to combat it. ADPU Publishing House, Baku. 2008, 148.
- Alekperov KA Soil-erosion zone and land protection. Moscow. 1980. 10-12.
- Aliev ZH. Scientific Validity of Approaches to Solving a Number of Agricultural Problems in Azerbaijan. Int Engine J. 1: 7 -13
- Antonov BA. Little Caucasus. In kn. "Geomorphology of Azerbaijan" Izd-vo AN Azerb. USSR, Baku: 1959. 213.
- Ibrahimov AA. Adverse effects of soil erosion on the ecological situation in Azerbaijan and ways to prevent it (study of the problem of efficient use of eroded lands and irrigation of agricultural crops in Azerbaijan). Works of the Institute of Erosion and Irrigation. Baku. 1998; 2: 40-43.
- Museyibov MA. Physical geography of Azerbaijan. Maarif Publishing House, Baku. 1998; 400.
- Ostrovsky J, Safarli S. The use of GIS software in the study of soil erosion in Azerbaijan and the definition of the conditions of their protection. Educational materials. Poland. 2010; 117.
- Соловей Т. Spatial analysis with the use of geoinformation systems tools. Textbook. Poland. 2012; 95.